











**AUTOMOTIVE** 

**INFOCOM** 

MOBILITY, ENERGY & ENVIRONMENT

AERONAUTICS

**SPACE** 

**DEFENCE & SECURITY** 

### Earth Observation – a new perspective for the Market

Elke Krätzschmar, Cornelius Zeller

Delhi, 2018/09/19




#### Content

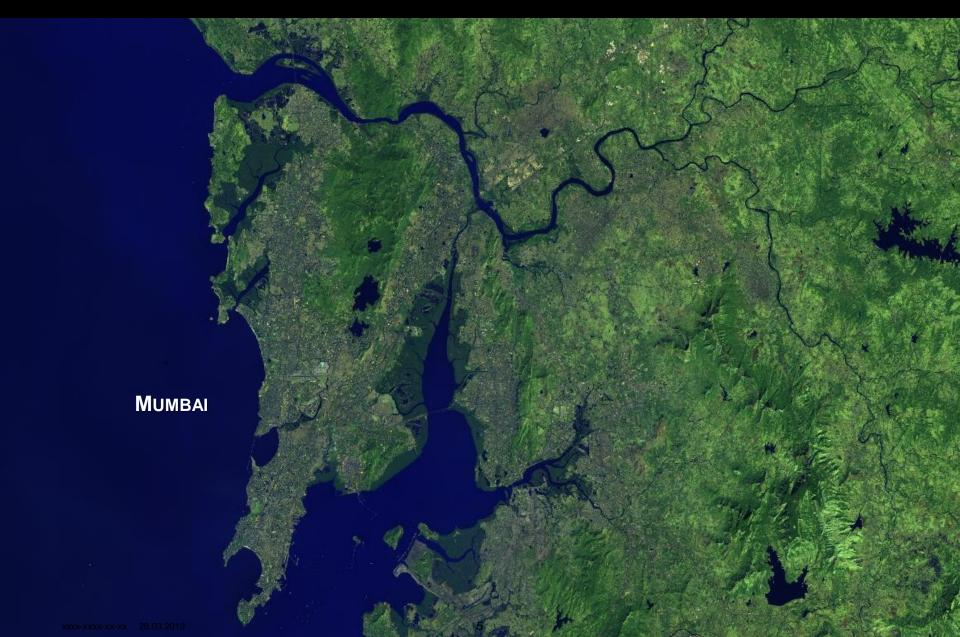
- Earth Observation Data Sources What can we see and what do you need?
- Remote Sensing & Image Analysis
  Why is it interesting to the energy market?
- Reference Project MicroGrid India (ESA)
   Use Cases and Examples of EO Services



### Why do we need to look at the whole picture?



### ... because we don't want to set up faulty models!



#### Content

- Earth Observation Data Sources
  What can we see and what do you need?
- Remote Sensing & Image Analysis
  Why is it interesting to the energy market?
- Reference Project MicroGrid India (ESA)
   Use Cases and Examples of EO Services




#### **Earth Observation Data**

VHR VERY HIGH RESOLUTION SATELLITE DATA







high level of detail single date


topographic mapping/ specific features

high costs

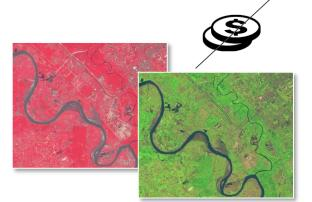
consider acquisition date!

archive (daily, 3 m)
moderate costs
time line analysis

time line analysis date-specific search infrastructure identification



archive (6 days, 10 m)
large areas at once
time line analysis
date-specific search



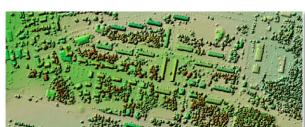
#### **Earth Observation Data**

**GLOBAL** COARSE DATA LAYER

RADAR NON-OPTICAL DATA

**TERRAIN** NON-OPTICAL







Sentinel - 1 Ra

... every sensor type, spatial and spectral resolution has its advantages and disadvantages

surface terrain/ ch timelines alm from c ... benefit – choose the best combination of the right data and approach of analysis


± km)

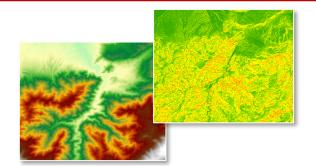
ble

ysis


draft segmentation

geo-spatial analysis (super-regional modelling)





## **Remote Sensing – Advanced Image Analysis**






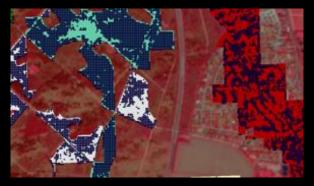
# **Remote Sensing – Advanced Image Analysis**

Land Use ... Change

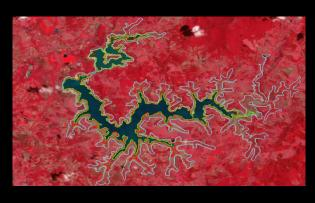





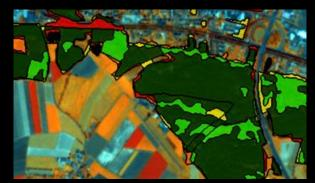






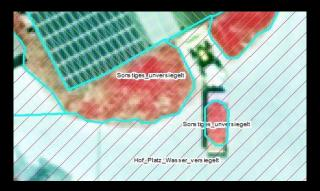


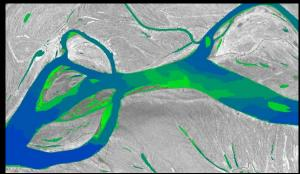






### **Remote Sensing – Advanced Image Analysis**





















#### Content

- Earth Observation Data Sources What can we see and what do you need?
- Remote Sensing & Image Analysis
  Why is it interesting to the energy market?
- Reference Project MicroGrid India (ESA)
  Use Cases and Examples of EO Services



#### **Reference Project**



# Integrated Applications for Microgrids in Developing Economies

(ESA AO/1-8891/17/UK/AD)

- · feasibility study with focus on site identification,
- benefits of Earth Observation data and techniques
- detailed interviews with microgrid developer

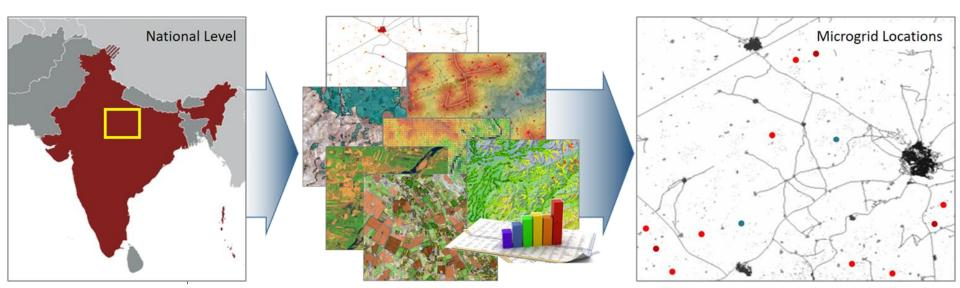


**European Space Agency** 

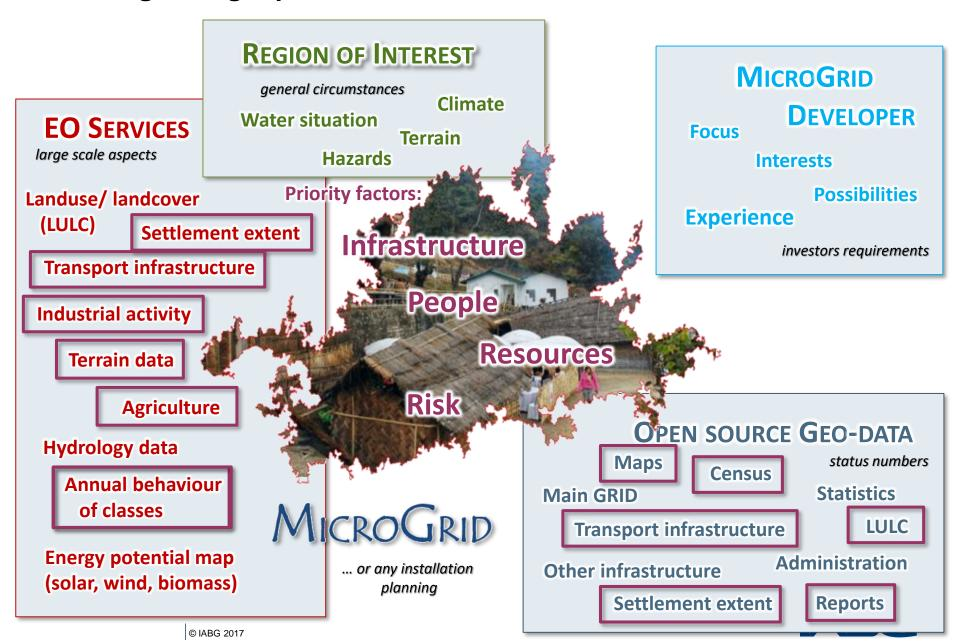




Expo Booth 14.17A



#### Finding the right place to act



#### Finding the right place to act



Infrastructure

People

Resources







#### Finding the right place to act



### Infrastructure

**People** 

Resources

Risk

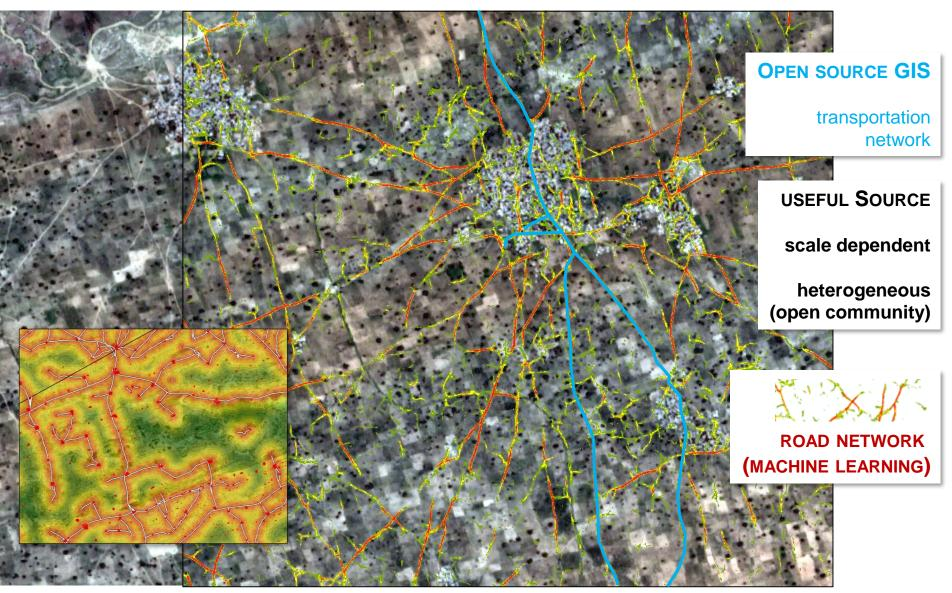


distribution & network ... accessibility





#### Machine learning for a fast overview







#### **Earth Observation Examples**



### Infrastructure









distribution & network ... accessibility



urban footprint & type ... number of users

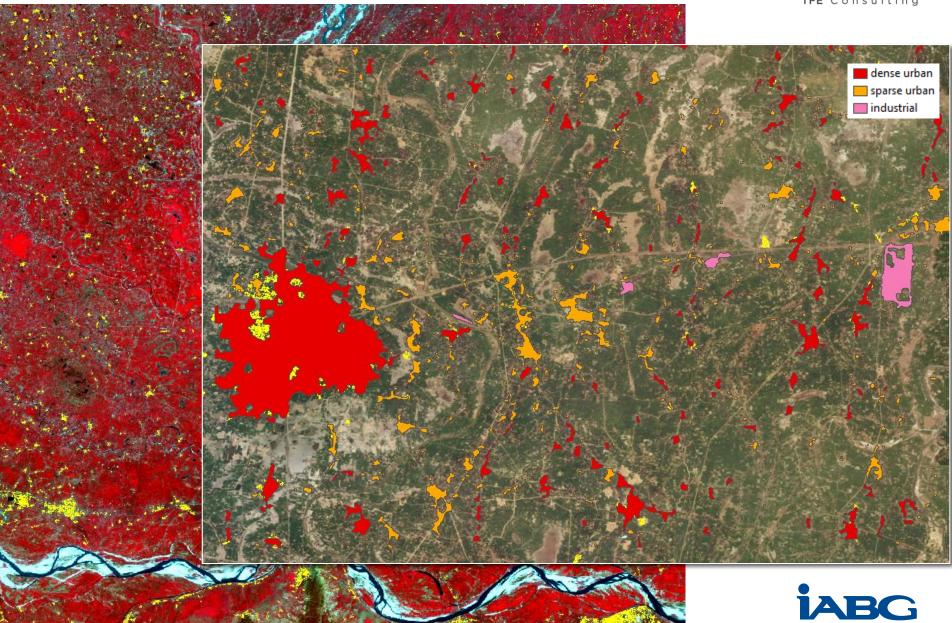






### **Open data sources – Global Urban Footprint (80/12m)**





#### **Earth Observation Examples**

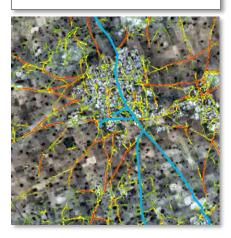


#### Risk

### Infrastructure



distribution & network
... accessibility



People



urban footprint & type
... number of users



Resources

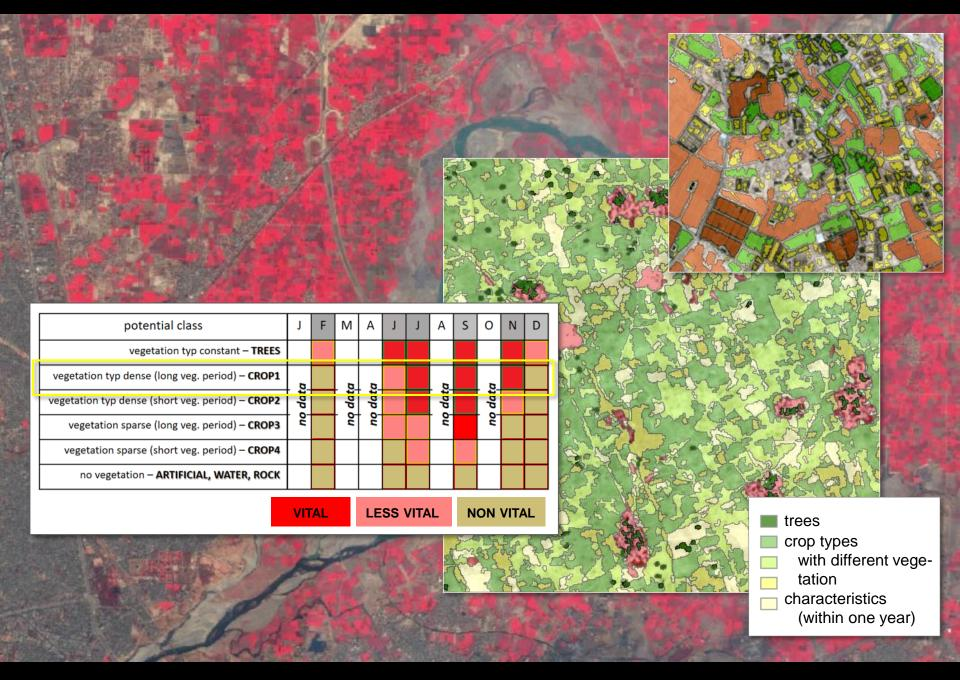


annual change & use ... production type









Satellite image (10m) analysis of vegetation vitality

#### **Earth Observation Examples**



### Infrastructure



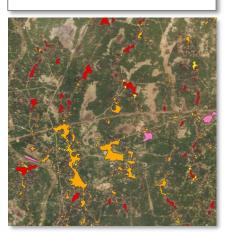
distribution & network
... accessibility



People



urban footprint & type
... number of users




Resources



annual change & use ... production type



Risk




hazard type & variance
... temporal change

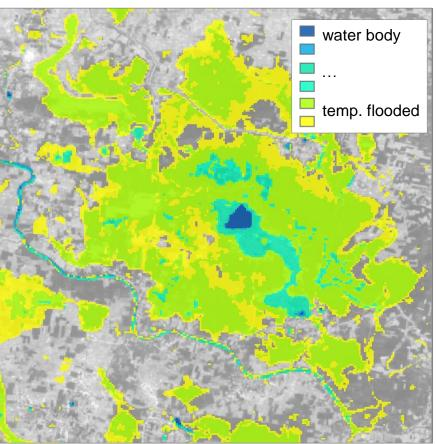




#### **Risk of flooding**











#### **Earth Observation Examples**



### Infrastructure



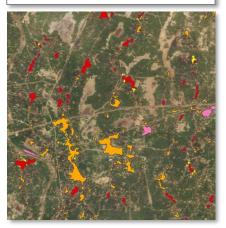
distribution & network
... accessibility



People



urban footprint & type
... number of users




Resources



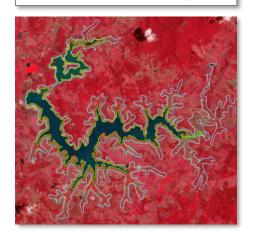
annual change & use
... production type



Risk



hazard type & variance
... temporal change








#### Earth Observation Examples become part of the Solution



TFE Consulting



**Interests** 

**DEVELOPER** 

**Possibilities** 

**Experience** 

Requirements



... or any other energy installation

Site Identification as a function of

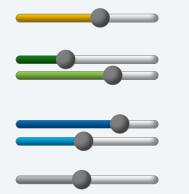
Village size hamlet ... city

Accessibility infrastructure distance

Ressources dominant size of fields potential crop type, ...

Risk natural flooding drought

Other aspects









#### Earth Observation Examples become part of the Solution












#### Earth Observation Examples become part of the Solution





- up-to-date information is important & can be cost-effective (Use Cases)
- provides new solutions (not considered so far)
- HR Sentinels allow to analyse large areas to comparably low costs and high homogeneity

in order to settle the services
... collect developers requirements
QUESTIONAIRE





#### ... LETS CREATE THE WHOLE PICTURE

#### THANK YOU FOR YOUR ATTENTION



#### Elke Kraetzschmar

responsible for Image Analysis & Remote Sensing

#### **Cornelius Zeller**

Specialist for Environmental Science

Hermann-Reichelt-Str.3 D-01109 Dresden Germany

+49 351 8923 145 Tel Fax +49 351 8923 2355

E-Mail kraetzschmar@iabg.de, zeller@iabg.de

Web www.iabg.de

