

Proceedings of the 2019 conference on Big Data from Space (BiDS'19)

---Turning Data into Insights---

19-21 February 2019 Munich (Germany)

Edited by P. Soille, S. Loekken, and S. Albani



EUROPEAN UNION SATELLITE CENTRE





European Space Agency

Joint Research Centre This publication is a Conference proceedings published by the Joint Research Centre (JRC), the European Commission's science and knowledge service. It aims to provide evidence-based scientific support to the European policymaking process. The scientific output expressed does not imply a policy position of the European Commission. Neither the European Commission nor any person acting on behalf of the Commission is responsible for the use that might be made of this publication.

Contact information

Name: Pierre Soille Address: European Commission, Joint Research Centre, Via Enrico Fermi 2749, TP 267, I-21027 Ispra (VA), Italy Email: <u>Pierre.Soille@ec.europa.eu</u> Tel.: +39 0332 78 9111

JRC Science Hub https://ec.europa.eu/jrc

JRC115761

EUR 29660 EN

PDF ISBN 978-92-76-00034-1 ISSN 1831-9424 doi: 10.2760/848593

Luxembourg: Publications Office of the European Union, 2019

© European Union, 2019

The reuse policy of the European Commission is implemented by Commission Decision 2011/833/EU of 12 December 2011 on the reuse of Commission documents (OJ L 330, 14.12.2011, p. 39). Reuse is authorised, provided the source of the document is acknowledged and its original meaning or message is not distorted. The European Commission shall not be liable for any consequence stemming from the reuse. For any use or reproduction of photos or other material that is not owned by the EU, permission must be sought directly from the copyright holders.

How to cite these proceedings: P. Soille, S. Loekken, and S. Albani (Eds.) Proc. of the 2019 conference on Big Data from Space (BiDS'2019), EUR 29660 EN, Publications Office of the European Union, Luxembourg, 2019, ISBN 978-92-76-00034-1, doi:10.2760/848593, 2019.

Preface

Big Data from Space refers to the massive spatio-temporal Earth and Space observation data collected by a variety of sensors - ranging from ground based to space-borne - and the synergy with data coming from other sources and communities. This domain is currently facing sharp developments with numerous new initiatives and breakthroughs from intelligent sensors' networks to data science application. These developments are empowering new approaches and applications in various and diverse domains influencing life on earth and societal aspects, from sensing cities, monitoring human settlements and urban areas to climate change and security.

The main objectives of the BiDS'19 Conference are:

- Focus on new paradigms of data intelligence addressing the entire value chain: data processing to extract information, the information analysis to gather knowledge, and knowledge transformation in value;
- Maximise the uptake and impact of multi-source space data;
- Promote the use of platforms and analytical methods to maximise the value extracted for scientific exploration and discovery, societal benefits, commercial exploitation and operational applications;
- Bring together major European actors, including research, industry, institutions, and users, to strengthen the communication and transfer of requirements, methods and technologies, and to reinforce an interdisciplinary approach;
- Promote research and applications in innovative/disruptive data analysis methods;
- Advance the upscale of new solutions from research and innovation to operational use (e.g. for the security domain);
- Promote cross-fertilisation with similar works in other data intensive domains (e.g. high-energy physics, microbiology, social media, etc.).

The BiDS'19 Conference is co-organised by the European Space Agency (ESA), the Joint Research Centre (JRC) of the European Commission, and the European Union Satellite Centre (SatCen). It is hosted by the German Aerospace Center (DLR) in Munich, one of the key European cities with numerous activities focused on space and aerospace developments and applications.

These proceedings consist of a collection of 75 short papers accepted for oral or poster presentation at the conference as a result of the peer-review process by the conference programme committee. The papers are lined up around the topics matching the oral sessions as well as the poster session, also organised by topics.

This 4th edition of the Big Data from Space conference is directed towards 'Turning Data into Insights'. Indeed, while the first editions of the conference concentrated on technologies and platforms capable of sustaining the sharp increase of data streams originating from space sensors, the development of efficient and effective methodologies and algorithms capable of extracting insights from these data is gradually becoming the main challenge. In this context, artificial intelligence and machine learning

techniques have started to play a key role as illustrated by numerous papers of this conference edition. Methodological developments are motivated by the pressing need to extract information on large areas and/or over long time series to better understand the dynamics of the processes that are shaping our planet and indeed our universe in the case of data collected by telescopes. The topic of analysis ready data has also emerged since the last edition and is closely linked with the development of new data cube representations. Big Data from Space is also introducing some new legal challenges and the need for further developments of standards and interoperable interfaces between the growing number of platforms hosting multi-petabyte scale data co-located with processing capabilities. All these topics as well as other generic key aspects of big data are mirrored in dedicated sections of these proceedings. They provide a snapshot of the current research activities, developments, and initiatives in Big Data from Space.

Further to the regular oral and poster contributions, the conference has been enriched by 5 enlightening invited keynote lectures addressing various big data topics of interest to Big Data from Space:

- 1. Artificial Intelligence and Data Science in Earth Observation by Xiaoxiang Zhu (DLR-IMF, Head of Department "EO Data Science")
- 2. *Mosaics in Big Data: Stratosphere, Apache Flink, and Beyond* by Volker Markl (Technical University Berlin, Data Analytics Lab & DFKI)
- 3. *Overview of JPL data science for Earth science* by Tomas Huang (NASA JPL, Computer Science for Data Intensive Applications)
- 4. *European Data Relay System Achievements and Capabilities* by Harald Hauschildt (European Space Agency, Telecom & Integrated Applications Dept.)
- Machine learning in Earth Observation data analysis by Gustau Camps-Valls (Universitat de València, Dpt. Enginyeria Electrònica (DIE), Image Processing Laboratory (IPL))

Additional conference materials such as electronic version of the slides presented at the conference, including those regarding the opening session talks and keynote lectures, are available on the conference website: www.bigdatafromspace2019.org.

Great thanks goes to all authors and presenters of BiDS'19 as well as the numerous participants (over 600 registrations from more than 50 different countries). Together, they have ensured the success of the 2019 conference on Big Data from Space. Special thanks goes to the Programme Committee members and the additional reviewers for their thorough reviews and detailed comments that were taken into account by the authors when preparing the final version of their paper included in these proceedings.

This edition of the BiDS conference is deeply grateful to the German Aerospace Center (DLR) for its strong support in having BiDS'19 hosted in Munich.

Pierre Soille, Sveinung Loekken, and Sergio Albani

Conference Chairs

General Chair

Sergio Albani	European Union Satellite Centre (SatCen)
Co-Chairs	

Jutta Graf	German Aerospace Center (DLR), Germany
Pierre Soille	European Commission, Joint Research Centre (JRC)
Sveinung Loekken	European Space Agency (ESA), ESRIN, Italy

Organising Committee

Sergio Albani	European Union Satellite Centre (SatCen)
Simon Baillarin	Centre National d'Études Spatiales (CNES), France
Peter Baumann	Jacobs University Bremen, Germany
Lorenzo Bruzzone	University of Trento, Italy
Mihai Datcu	German Aerospace Center (DLR), Germany
Raffaella Franco	European Space Agency (ESA), ESTEC, The Netherlands
Jean-Pierre Gleyzes	Centre National d'Études Spatiales (CNES), France
Jutta Graf	German Aerospace Center (DLR), Germany
Michele Iapaolo	European Space Agency (ESA), ESRIN, Italy
Pieter Kempeneers	European Commission, Joint Research Centre (JRC)
Sveinung Loekken	European Space Agency (ESA), ESRIN, Italy
Vicente Navarro	European Space Agency (ESA), ESAC, Spain
Pierre Soille	European Commission, Joint Research Centre (JRC)
Juan Luis Valero	European Union Satellite Centre (SatCen)
Raffaelle Vitulli	European Space Agency (ESA), ESTEC, The Netherlands

Local Organising Committee

Doris Klein	German Aerospace Center (DLR), Germany
Katrin Molch	German Aerospace Center (DLR), Germany
Johannes Schmidt	German Aerospace Center (DLR), Germany

Programme Committee

Selim Aksoy	Bilkent University, Turkey
Mirko Albani	European Space Agency
Sergio Albani	European Union Satellite Centre (SatCen)
Christophe Arviset	European Space Agency (ESA), ESAC, Spain

Simon Baillarin Peter Baumann Francesca Bovolo Lorenzo Bruzzone Francesco Casu Esther Conway Christina Corbane Mihai Datcu Begum Demir Yves-Louis Desnos Liang Feng Raffaella Franco Steffen Fritz Paolo Gamba Jean-Pierre Gleyzes Jutta Graf Jacopo Grazzini Harm Greidanus Steve Groom Michele Iapaolo Jordi Inglada Francois Jocteur Monrozier **Pieter Kempeneers** Doris Klein Riccardo Lanari Henri Laur Samantha Lavender Michele Lazzarini Jacqueline Le Moigne Sébastien Lefèvre Guido Lemoine Sveinung Loekken Michele Manunta Lewis Mcgibbney Katrin Molch Vicente Navarro Allan A. Nielsen Simon Oliver Frank Ostermann Edzer Pebesma Jean-François Pekel

Jean-François Peke Rui Santos Michael Schick

Centre National d'Études Spatiales (CNES), France Jacobs University Bremen Fondazione Bruno Kessler University of Trento IREA, National Research Council (CNR), Italy Science and Technology Facilities Council (UK) European Commission, Joint Research Centre (JRC) German Aerospace Center (DLR), Germany TU Berlin European Space Agency (ESA), ESRIN, Italy Universulty of Edinburgh European Space Agency (ESA), ESTEC, The Netherlands International Institute for Applied Systems Analysis (IIASA), Austria University of Pavia, Italy Centre National d'Études Spatiales (CNES), France German Aerospace Center (DLR), Germany DG ESTAT (Eurostat) - European Commission European Commission, Joint Research Centre (JRC) IPAC/Caltech, USA European Space Agency (ESA), ESRIN, Italy Centre National d'Études Spatiales (CNES)-CESBIO, France Centre National d'Études Spatiales (CNES), France European Commission, Joint Research Centre (JRC) German Aerospace Center (DLR), Germany IREA, National Research Council (CNR), Italy European Space Agency (ESA), ESRIN, Italy Pixalytics Ltd European Union Satellite Centre (SatCen) National Aeronautics and Space Administration (NASA), USA Université de Bretagne Sud, France European Commission, Joint Research Centre (JRC) European Space Agency (ESA), ESRIN, Italy IREA, National Research Council (CNR), Italy National Aeronautics and Space Administration (NASA), USA German Aerospace Center (DLR), Germany European Space Agency (ESA), ESAC, Spain Technical University of Denmark Geoscience Australia Faculty of Geo-Information Science and Earth Observation (ITC). The Netherlands Inst. for geoinformatics, Univ of Muenster, Germany European Commission, Joint Research Centre (JRC) European Space Agency (ESA), ESOC, Germany EUMETSAT

John Schnase)
--------------	---

Pierre Soille Peter Strobl Vasileios Syrris Corina Vaduva Juan Luis Valero Joost van Bemmelen Raffaele Vitulli Julia Wagemann Wolfgang Wagner Gui-Song Xia Xiaoxiang Zhu

ζ.
i-

Additional Reviewers

Beck, Pieter Chen, Wei Della Vecchia, Andrea Lazzarini, Michele Maggio, Iolanda Mirmahboub, Behzad Mou, Lichao Popescu, Anca Verhegghen, Astrid Wang, Yuanyuan European Commission, Joint Research Centre (JRC) Institute of Remote Sensing and Digital Earth (RADI), China European Space Agency (ESA) European Union Satellite Centre (SatCen) European Space Agency (ESA) Université de Bretagne Sud, France German Aerospace Center (DLR), Germany European Union Satellite Centre (SatCen) European Commission, Joint Research Centre (JRC) Technical University of Munich (TUM)

Table of Contents

Data Analytics and Artificial Intelligence	
ROAD PASSABILITY ESTIMATION USING DEEP NEURAL NETWORKS AND SATELLITE IMAGE PATCHES	1
MULTI-TASK DEEP LEARNING FROM SENTINEL-1 SAR: SHIP DETECTION, CLASSIFICATION AND LENGTH ESTIMATION Clément Dechesne, Sébastien Lefèvre, Rodolphe Vadaine, Guillaume Hajduch and Ronan Fablet	5
 EUCLID – AI IN THE DARK SPACE. Maurice Poncet, Antoine Basset, Samuel Farrens, Alexandre Bruckert, Morgan Gray, Didier Vibert, Alain Schmitt, Sara Jamal, Vincent Le Brun, Olivier Le Fèvre, Christian Surace, Marc Huertas-Company, Hervé Dole, Elie Soubrié, Raphael Peralta and Rémi Cabanac 	9
A NEW LARGE-SCALE SENTINEL-2 BENCHMARK ARCHIVE AND A THREE-BRANCH CNN FOR CLASSIFICATION OF SENTINEL-2 IMAGES Gencer Sumbul, Begüm Demir and Volker Markl	15
DATA SCIENCE WORKFLOWS FOR THE CANDELA PROJECT Mihai Datcu, Octavian Dumitru, Gottfried Schwarz, Fabien Castel and Jose Lorenzo	19
Data Discovery and Access	
HERE IS MY QUERY, WHERE ARE MY RESULTS? A SEARCH LOG ANALYSIS OF THE EOWEB GEOPORTAL	23
EO ON-LINE DATA ACCESS IN THE BIG DATA ERA Gaetano Pace, Michael Schick, Andrea Colapicchioni, Antonio Cuomo and Uwe Voges	27
ESA SPACE DATA AND ASSOCIATED INFORMATION LONG TERM PRESERVATION, DISCOVERY AND ACCESS	31
Interactive Processing and Visualisation	
A WEB OF DATA ANALYTICS SERVICES	35
ACTINIA: CLOUD BASED GEOPROCESSING Markus Neteler, Sören Gebbert, Carmen Tawalika, Anika Bettge, Hajar Benelcadi, Fabian Löw, Till Adams and Hinrich Paulsen	41
ADVANCES IN INTERACTIVE PROCESSING AND VISUALISATION WITH JUPYTER ON THE JRC BIG DATA PLATFORM (JEODPP) Davide De Marchi and Pierre Soille	45
THE PANGEO BIG DATA ECOSYSTEM AND ITS USE AT CNES	49
New Challenges for Big Data	_
QUOTING AND BILLING: COMMERCIALIZATION OF BIG DATA ANALYTICS	53
NEW LEGAL CHALLENGES FOR EARTH OBSERVATION DATA AND SERVICES? Ingo Baumann and Gerhard Deiters	57

TOWARDS ECOLOGICAL STEWARDSHIP BASED ON SPATIALLY EXPLICIT ECOSYSTEM ACCOUNTS Jean-Louis Weber	61
Analysis Ready Data	
SENTINEL-2 SEMANTIC DATA & INFORMATION CUBE AUSTRIA Dirk Tiede, Martin Sudmanns, Hannah Augustin, Stefan Lang and Andrea Baraldi	65
FROM ANALYSIS-READY DATA TO ANALYSIS-READY SERVICES: CHALLENGES AND HELPERS FOR EO SERVICE PROVIDERS Peter Baumann	69
DATACUBES AS A TOOL FOR ANALYSIS READY DATA INTER-COMPARISON Simon Oliver, Lan-Wei Wang, Medhavy Thankappan, Tina Yang, Fuqin Li and Joshua Sixsmith	73
DEVELOPING IMAGE PROCESSING CHAINS FOR THE THEIA LAND DATA CENTRE TO PROVIDE NEAR REALTIME MULTI-SATELLITE IMAGE PRODUCTS Peter Kettig and Joelle Donadieu	77
MACHINE LEARNING FOR CROP TYPE IDENTIFICATION USING COUNTRY-WIDE, CONSISTENT SENTINEL-1 TIME SERIES	81
Applications and Services	_
FROM BIG COPERNICUS DATA TO BIG INFORMATION AND BIG KNOWLEDGE: THE COPERNICUS APP LAB PROJECT	85
AUTOMATIC IMAGE DATA ANALYTICS FROM A GLOBAL SENTINEL-2 COMPOSITE FOR THE STUDY OF HUMAN SETTLEMENTS Christina Corbane, Panagiotis Politis, Pieter Kempeneers, Martino Pesaresi, Dario Rodriguez, Vasileios Syrris and Pierre Soille	89
NEAR-REAL TIME DATA MANAGEMENT AND PROCESSING SYSTEM TO DEVELOP AND VALIDATE SPACE WEATHER SERVICES Angelo Fabio Mulone, Marta Casti, Roberto Susino, Rosario Messineo, Ester Antonucci, Gabriele Chiesura, Daniele Telloni, Ruben De March, Enrico Magli, Alessandro Bemporad, Gianalfredo Nicolini, Silvano Fineschi, Filomena Solitro and Michele Martino	93
MAPPING THE SURFACE DEFORMATION AT NATIONAL SCALE THROUGH THE AWS CLOUD IMPLEMENTATION OF THE S1 P-SBAS PROCESSING CHAIN Ivana Zinno, Manuela Bonano, Francesco Casu, Claudio De Luca, Michele Manunta, Mariarosaria Manzo, Giovanni Onorato and Riccardo Lanari	97
FACING THE GEOSPATIAL INTELLIGENCE CHALLENGES IN THE BIG EO DATA SCENARIO 1 Sergio Albani, Paula Saameño, Michele Lazzarini, Anca Popescu and Adrian Luna	01
The Time Dimension	_
CLOUD BASED SPATIO-TEMPORAL ANALYSIS OF CHANGE IN SEQUENCES OF SENTINEL IMAGES	05

WORLDWIDE MULTITEMPORAL CHANGE DETECTION USING SENTINEL-1 IMAGES . . 113 Elise Koeniguer, Jean-Marie Nicolas and Fabrice Janez

Data Processing and Analysis
MICROCARB CNES MICROSATELLITE MISSION TO CHARACTERIZE CO2 SURFACE FLUXES: SIZING OF THE MISISON CENTRE
PHENOLOGY AT CONTINENTAL SCALE: ONE SIZE DOES NOT FIT ALL
PRODUCTION OF COPERNICUS HIGH RESOLUTION LAYERS 2018 - A LARGE-SCALE LAND COVER MAPPING ENVIRONMENT ON MUNDI (COPERNICUS DIAS) 125 Marcus Sindram, Gernot Ramminger, Martin Ickerott, Carolin Sommer, Anna Homolka, Christoff Fourie, Christoph Rieke, Cornelia Storch and Benjamin Mack
CLOUD COMPUTING CASE STUDIES AND APPLICATIONS FOR THE SPACE AND SECURITY DOMAIN
Anca Popescu, Adrian Luna, Sergio Albani, Vasileios Kalogirou and Jean-Philippe Robin CLOUD BURSTING EXPERIMENT AT CNES
Data and Information Systems
USE CASES FOR THE ESAC SCIENCE EXPLOITATION AND PRESERVATION PLATFORM
JASMIN: MANAGING VARIETY IN A CLIMATE DATA COMMUNITY PLATFORM
COPERNICUS GLOBAL LAND MAPPING FROM PRIVATE TO PUBLIC CLOUD
EVER-EST: THE PLATFORM ALLOWING SCIENTISTS TO CROSS-FERTILIZE AND CROSS-VALIDATE DATA
ONLINE DATA ACCESS AND BIG DATA PROCESSING IN THE GERMAN COPERNICUS DATA AND EXPLOITATION ENVIRONMENT (CODE-DE)
Posters: Machine Learning and Artificial Intelligence
QUERY PLANET - DEMOCRATISING INSIGHTS FROM EO BIG DATA
EXPLORATION OF NATURAL LANGUAGE PROCESSING TECHNIQUES TO LINK SCIENTIFIC PUBLICATIONS WITH OBSERVATIONAL DATA
SATELLITE REMOTE SENSING OF OZONE USING A FULL-PHYSICS INVERSE LEARNING MACHINE

MULTI-TEMPORAL LAND COVER CLASSIFICATION USING SENTINEL DATA AND THE EO-LEARN OPEN-SOURCE PYTHON PROJECT
Matic Lubej, Matej Aleksandrov, Matej Batic, Miha Kadunc, Grega Milcinski, Devis Peressutti and Anze Zupanc
HOW MANY ROADS? OBJECT SEGMENTATION ON SATELLITE IMAGERY IN A
PRODUCTION ENVIRONMENT
REMOTE SENSING DATA ANALYTICS WITH THE UDOCKER CONTAINER TOOL USING MULTI-GPU DEEP LEARNING SYSTEMS
Gabriele Cavallaro, Valentin Kozlov, Markus Götz and Morris Riedel
AN EXPLORATION OF CONVOLUTIONAL RECURRENT NETWORKS FOR LARGE-SCALE LAND COVER PREDICTION USING MODIS ARCHIVES
Alejandro Coca-Castro, Marc Rußwurm and Mark Mulligan
Posters: Analysis Ready Data and Data Cubes
CEOS ANALYSIS READY DATA FOR LAND – SUPPORTING THE EARTH OBSERVATION COMMUNITY TO GET THE BEST VALUE FROM THE BIG DATA WAVE FROM SPACE
Andreia De Avila Siqueira, Adam Lewis, Medhavy Thankappan, Zoltan Szantoi, Philippe Goryl, Takeo Tadono, Ake Rosenqvist, Jonathon Ross, Steven Hosford, Susanne Mecklenburg, Kurtis Thone, Steven Labahn, Brian Killough and Jennifer Lacey
SENTINEL-2 AND LANDSAT-8 ANALYSIS READY DATA: TOWARDS A SERVICE PROTOTYPE FOR ON-DEMAND PROCESSING USING THE ESA RESEARCH AND SERVICE SUPPORT
Roberto Cuccu, José Manuel Delgado Blasco, Giovanni Sabatino, Mauro Arcorace, Giancarlo Rivolta, Joost van Bemmelen, Steven Hosford and Ferran Gascon
SELECTIVE DATA PROCESSING IN DIAS FOR LOCALIZED TIME SERIES ANALYSIS - A SPECIFIC USE CASE FOR A GENERIC DIAS PROCESSING SUITE
PYROSAR: A PYTHON FRAMEWORK FOR LARGE-SCALE SAR SATELLITE DATA PROCESSING
John Truckenbrodt, Felix Cremer, Ismail Baris and Jonas Eberle
Posters: Toolboxes and Applications
SAR ALTIMETRY PROCESSING ON DEMAND FOR CRYOSAT-2 AND SENTINEL-3 USING THE ESA RESEARCH AND SERVICE SUPPORT
STANDALONE SOFTWARE FOR DETECTING CHANGES IN SAR AND OPTICAL IMAGES
D-MOSS: AN INTEGRATED DENGUE EARLY WARNING SYSTEM DRIVEN BY EARTH OBSERVATIONS IN VIETNAM
Gina Tsarouchi, Iacopo Ferrario, Quillon Harpham, Alison Hopkin and Darren Lumbroso
AUTOMATIC GENERATION OF SENTINEL-1 DINSAR CO-SEISMIC MAPS
TREE HEALTH ASSESSMENT FOR SATELLITE CALIBRATION AND VALIDATION USING MULTISPECTRAL TERRESTRIAL LIDAR

BIG DATA APPLICATIONS FOR IMPROVED MIGRATION PROGNOSIS
Posters: Interoperability, Interfaces, and New challenges
EOPEN: OPEN INTEROPERABLE PLATFORM FOR UNIFIED ACCESS AND ANALYSIS OF EARTH OBSERVATION DATA
OPENEO - A STANDARDISED CONNECTION TO AND BETWEEN EARTH OBSERVATION SERVICE PROVIDERS
THE BETTER PROJECT – DELIVERING CONTINUOUS EO BASED DATA STREAMS TO ADDRESS KEY SOCIETAL CHALLENGES Nuno Grosso, Fabrice Brito, Pedro Gonçalves, Simon Scerri, Mohammad Nammous, Rogerio Bonifacio, Valentin Pesendorfer, Anca Popescu, Michele Lazzarini, Sergio Albani, Nikhil Prakash, David Petit, Vânia Fonseca, Nuno Almeida, Diego Lozano García and Nuno Catarino
HIGH RESOLUTION SATELLITE IMAGERY AND POTENTIAL IDENTIFICATION OF INDIVIDUALS 237 Cristiana Santos, Delphine Miramont and Lucien Rapp
Posters: Time Series Analysis and Change Detection
CONTINENT WIDE MONITORING OF GLACIER SURFACE ELEVATION CHANGES AND GLACIER MASS BALANCES
ENSURING SPATIAL AND TEMPORAL CONSISTENCIES FOR THE TIME SERIES OF THE COPERNICUS LAND MONITORING PAN-EUROPEAN HIGH RESOLUTION
LAYERS
SATELLITES MONITORING DATA INSIGHT ANALYSIS THROUGH WAVELETS-BASED METHODS
Carlo Ciancarelli, Arturo Intelisano and Silvio Giuseppe Neglia
Posters: Image and Signal Processing
ROBUST PLANE DETECTOR FOR MULTI-SENSOR SATELLITE IMAGES
SATELLITE IMAGE COMPRESSION BASED ON HIGH EFFICIENCY VIDEO CODING STANDARD - AN EXPERIMENTAL COMPARISON WITH JPEG 2000
DIMENSIONALITY REDUCTION OF OPTICAL DATA: APPLICATION TO TOTAL OZONE COLUMN RETRIEVAL

Posters: Processing Platforms and Cloud Computing

SOFTWARE DEVELOPMENT AND VALIDATION UPDATED TO BIG DATA WORLD FOR THE PROCESSING OF GAIA DATA IN CNES
PROTOTYPING OF THE DISTRIBUTED DATA PROCESSING CENTER OF LISA
OPEN SOURCE MULTI-CLOUD EO FRAMEWORK
BIG DATA GNSS FOR INTERMEDIATE FREQUENCY RECORDING STATIONS
GEOINFORMATION SERVICE OF THE RUSSIAN EO-SPACE SYSTEMS INFORMATION PRODUCTS
Posters: Data Hubs, Catalog, and Preservation
COPERNICUS AUSTRALASIA - TYRANNY OF DISTANCE
NEW INFRASTRUCTURE & AUTOMATIC INFORMATION EXTRACTION FOR DISRUPTIVE SERVICES BASED ON EO PRODUCTS
TOWARDS A HERITAGE MISSION VALORISATION ENVIRONMENT
REGARDS – A GENERIC CATALOG ACCESS SYSTEM AND DATA VALORIZATION TOOL
DISTRIBUTING BIG ASTRONOMICAL CATALOGUES WITH GREENPLUM

HOW MANY ROADS? OBJECT SEGMENTATION ON SATELLITE IMAGERY IN A PRODUCTION ENVIRONMENT

Iris Wieser, Peter Schauer, Martin Angelhuber, Martin Riedl, Paul Fischer, Elisa Canzani

Industrieanlagenbetriebsgesellschaft (IABG) mbH Ottobrunn, Germany

ABSTRACT

Developing automated information extraction methods is indispensable for handling the large amount of satellite imagery operated by governments and businesses around the world. Recent advances in the area of deep learning have successfully contributed to automating traditional object detection tasks. This work applies a well-known convolutional neural network (CNN) to extract roads from satellite images which are diverse in terms of spatial resolution, landscape, viewing angle, and other properties. We first conduct several experiments by training a U-Net based network on high-resolution satellite imagery of 11 regions in 3 continents. In a second step, we apply another network trained on thinned targets, followed by a centerline algorithm and a custom simplification algorithm to transform the results to a connected vector representation. In this paper, we propose a complete workflow for automated road extraction with a special focus on the applicability in a vector data production environment.

Index Terms— Deep Learning, Semantic Segmentation, Remote Sensing, Convolutional Neural Network, Road Extraction

1. INTRODUCTION

Retrieving information from high-resolution satellite imagery is essential for a wide range of application fields, such as mobility, agriculture, and defense. A common approach to extract features is to manually segment or vectorize the images. This is a time-consuming task and requires a high level of expertise. Therefore this approach does not scale well to the drastically increasing amounts of satellite data available.

Most established approaches for automating object recognition tasks are limited to specific scenarios (e.g. land cover) or satellite specifications (e.g. resolutions), such as [9]. Due to these generalization limitations, they often fail to meet customer quality requirements.

Novel network architectures proposed in the field of deep learning, such as U-Nets [10], received particular attention for their performance in pixel-wise semantic segmentation and their generalization capabilities. They have been applied successfully to one-class segmentation tasks, such as road detection [1, 7], and multi-class segmentation tasks [3, 5], such as detection of vegetation, buildings, water bodies and so on.

The segmentation output is usually represented as a raster graphic. However, for many practical applications the output needs to be in a vector format. There are several methods to convert raster representations of line features, like roads or rivers, to vector representations and create simplified and connected graphs. For example, Haunert and Sester [2] present an automatic approach to create road centerlines using special characteristics of straight skeletonization algorithms. Máttyus et al. [6] suggest a shortest path algorithm to close missing connections in the extracted road graph.

While most research investigates single aspects of road detection with a major focus on algorithmic challenges [8], we explore the application of deep learning for road detection in geo-data production environments towards leveraging rapid-mapping applications like disaster mapping. For this, the models need to a) generalize well to different satellite scenes with different spatial resolutions, regions in the world, seasons, and so on and b) be efficient in terms of training and prediction time, and c) provide a vector data output for subsequent processing.

In this paper, we propose a workflow that is applicable in a geo-data production environment. We refer to road detection for demonstration purpose. In general, our approach can be applied to other domains to support different object segmentation tasks in satellite image analysis, like coniferous forest segmentation. Based on manually - and thus highly accurate - labeled satellite scenes taken from different regions in the world, our approach is highly generic in terms of different scenarios and satellite specifications. By using model ensemble methods and postprocessing steps, we can generate an accurate vector representation of the road network from satellite imagery, while taking into account the requirements of production environments.

2. DATA

For training, high-resolution satellite images with a spatial resolution of 1 m are used. So far, we selected 19 areas of interest (AOI) and labeled them manually with ArcGIS. The

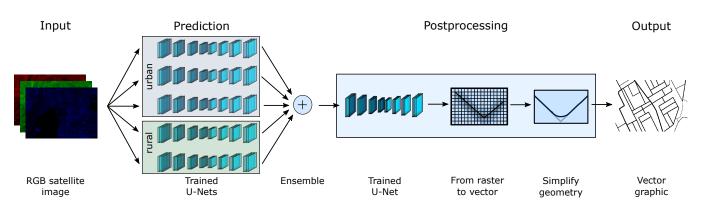


Fig. 1. Our proposed workflow to extract road vectors from satellite imagery in a production environment.

selected AOIs contain both rural and urban areas of 11 regions in 3 different continents (i.e. Europe, Africa, and Central America). In total, the imagery currently covers a surface of about 420 km^2 .

To test the transferability of our workflow to other scenarios (e.g. seasons, climate zones) and sensor specifications (e.g. spatial and radiometric resolution, viewing angles), we use satellite imagery from various satellites, such as SkySat, Planet Dove, Sentinel-2 and others.

3. METHODOLOGY

Fig. 1 illustrates our proposed workflow, which we implemented in Keras. It consists of two phases: prediction and postprocessing. We use an input size of (512, 512) with 3 channels (RGB). These input images are classified at pixel level as roads in the prediction phase. In the postprocessing phase, the conversion from raster to vector representation takes place in three steps. First, we use another U-Net to thin the detected roads and fill gaps in the road network. This is an important preparation for the second step, the conversion from raster data to centerlines, and eventually vector data. The third step is the simplification of the vector data.

For the prediction, we use the network architecture shown in Fig. 2, which is based on the U-Net architecture originally proposed by Ronneberger et al. [10]. The U-Net is an adaption of a fully convolutional network specifically designed to solve segmentation problems.

Our architecture consists of 3 downsampling blocks for encoding and 3 upsampling blocks for decoding. A downsampling block has 3 convolutional layers and a max pooling layer of size (2, 2). Each convolution layer consists of a convolution, a batch normalization and a ReLu activation function. Conversely, an upsampling block has 3 convolutional layers and a transposed convolutional operation. The number of filters is increased after every block by a factor of two in the decoding part and decreased by a factor of two in the encoding part. For training we use an Adam optimizer with a loss function that is a convex combination of the cross-entropy and

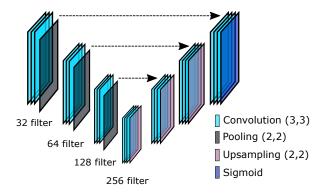


Fig. 2. The applied network architecture based on a fully connected U-Net. The amount of filters duplicates by each down-sampling block.

the negative logarithm of the Jaccard index as in [1], i.e.

$$L(X, \hat{X}) = \alpha H(X, \hat{X}) - (1 - \alpha) \log(J(X, \hat{X})),$$

where H is the binary cross-entropy and J is the Jaccard index.

For the prediction phase of our workflow, we have trained 3 models on images that contain mainly urban areas, while 2 models are trained on mainly rural-like regions. The images are clustered as "rural" and "urban" by the amount of road pixel in the target. Then, we average the predictions of these 5 models. The ensemble of these models allows an accurate segmentation in both rural and urban areas.

For the postprocessing, we apply another network of the same architecture which is trained using centerlines derived from vector data as labels and the predictions of the first network as features. We smooth these predictions by a filter and use it as input for the raster to vector conversion. Then, we convert the road polygons to their centerline. To fit quality requirements for road vector data, junctions are generalized and reconstructed with respect to topological and geometrical features. We finally simplify the road lines by removing unnecessary vertices within a specified distance.

doi:10.2760/848593



(a) Original satellite scene

(b) Prediction (raster)

(c) Postprocessing (vector)

(d) Ground truth

Fig. 3. Intermediate outputs of the steps in our workflow.

4. RESULTS AND DISCUSSION

An example of intermediate and final outputs of our workflow is shown in Fig. 3. From left to right, it shows a satellite image with a spatial resolution of 1 m (a) on which a pixelwise object segmentation is applied by an ensemble of 5 models (b) and is then converted to the final vector output (c). For comparison, the manually created ground-truth vector is also displayed (d). Note that all satellite scenes shown and discussed in this section have not been included in the training.

We have used 4 GPUs for training. Based on our train set of roughly 420 km^2 the training of 5 models took about 3 h.

Even though the prediction in Fig. 3 (b) appears rather accurate, we face challenges in converting this raster graphic to vectors, as it contains small segments of false positives or false negatives. Therefore, postprocessing is necessary and essential to obtain a meaningful vector representations.

During development we noticed that commonly used metrics, such as the Jaccard index or F1 score, are not sufficient to describe the correctness of the output. As they measure the accuracy based on the raster graphic, they do not necessarily yield a good estimate of the quality of the road network as vectors. For example, those scores do not indicate if and how many small missing segments exist. Thus, they can not infer the connectedness of the vector graph which is an important graph property for the usability of the output.

In a production environment it is important that the objects can be segmented a) to high accuracy, b) as vector representations, and c) in a minimal amount of time. The big advantage of the type of networks we implement is that they can be adjusted to arbitrary size of input images. Hence, when using a sliding window approach for predicting large satellite scenes, one can tune the window size to best use the available hardware. This allows deployment of the models on systems with limited computational power and flexible distribution to scale with increasing demand. A prediction of a 20 km^2 scene with a spatial resolution of 1 m takes 4 min using a NVIDIA GTX 1060 graphic card (136 min using CPU only). Thus, the user can obtain a very good first impression of unknown regions already before further postprocessing steps. Fig. 4 shows a satellite image of Nigeria. The OpenStreetMap data is very sparse in this area, as shown in blue. However, our pre-



Fig. 4. Exemplary Planet Dove satellite image showing a region in Nigeria with a spatial resolution of 3 m. The corresponding OpenStreetMap data is illustrated in blue. Our prediction is shown in pink, given an impression of how many roads truly exist in this region.

diction, illustrated in pink, allows the user to quickly extract how many roads roughly exists in this scene.

Moreover, our workflow can be applied to satellite imagery with various satellite specifications. Fig. 5 shows 4 satellite images of different regions. They vary in their spatial resolutions (from 1 m to 10 m) and include both urban and rural areas. By the combination of prediction and post-processing our workflow outputs connected vector representations for various satellite images. The final vector representations are illustrated in the second row on top of the corresponding satellite image. Thus, our workflow can be easily scaled for deployment in production as a part of automatic feature labeling systems for satellite imagery analysis.

5. CONCLUSION

Satellite imagery is highly important for a wide range of applications, such as topographic, land cover and disaster

doi:10.2760/848593

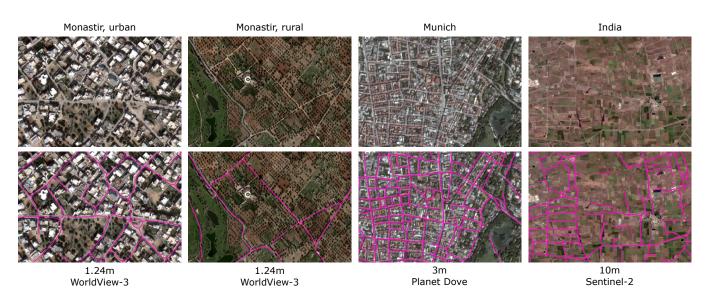


Fig. 5. Exemplary results of our proposed workflow. 4 different satellite images are shown in the top row. The bottom images show the satellite scene with the vector output of our workflow (shown in pink).

mapping, as well as change detection. Due to the increasing amount of satellite data and rapid change of infrastructures, it becomes extremely relevant to automate the process of object segmentation. We propose a workflow that enables object segmentation in satellite imagery in a production environment. In particular, we demonstrate our workflow by applying it to road segmentation tasks. Our generic method comprises a prediction phase with several architectures followed by various postprocessing operations. This workflow allows an automatic extraction of a vector representation from a satellite scene.

We obtain high computational efficiency by using fully convolutional neural networks. The algorithm is able to predict a 20 km^2 scene with a spatial resolution of 1 m within a few minutes on a middle class graphic card. This allows the user to obtain almost immediately a first impression of unknown regions. Another advantage is the diversity of our dataset. We train our models on both rural and urban areas to achieve a high transferability to regions not included in the training set, while obtaining comparable results.

REFERENCES

- [1] Alexander Buslaev, Selim Seferbekov, Vladimir Iglovikov, and Alexey Shvets. Fully convolutional network for automatic road extraction from satellite imagery. In *The IEEE Conference on Computer Vision and Pattern Recognition (CVPR) Workshops*, 2018.
- [2] Jan-Henrik Haunert and Monika Sester. Area collapse and road centerlines based on straight skeletons. *GeoInformatica*, 12(2): 169–191, 2008.
- [3] Vladimir Iglovikov, Sergey Mushinskiy, and Vladimir Osin. Satellite imagery feature detection using deep convolutional

neural network: A kaggle competition. *arXiv preprint arXiv:1706.06169*, 2017. URL https://arxiv.org/pdf/1706.06169.pdf.

- [4] P. Kaiser, J. D. Wegner, A. Lucchi, M. Jaggi, T. Hofmann, and K. Schindler. Learning aerial image segmentation from online maps. *IEEE Transactions on Geoscience and Remote Sensing*, 55(11):6054–6068, Nov 2017. ISSN 0196-2892. doi: 10. 1109/TGRS.2017.2719738.
- [5] Martin Längkvist, Andrey Kiselev, Marjan Alirezaie, and Amy Loutfi. Classification and segmentation of satellite orthoimagery using convolutional neural networks. *Remote Sensing*, 8 (4):329, 2016.
- [6] Gellért Máttyus, Wenjie Luo, and Raquel Urtasun. Deeproadmapper: Extracting road topology from aerial images. 2017 IEEE International Conference on Computer Vision (ICCV), pages 3458–3466, 2017.
- [7] Volodymyr Mnih and Geoffrey E Hinton. Learning to detect roads in high-resolution aerial images. In *European Conference on Computer Vision*, pages 210–223. Springer, 2010.
- [8] Javier A. Montoya-Zegarra, Jan Dirk Wegner, L'ubor Ladicky, and Konrad Schindler. Semantic segmentation of aerial images in urban areas with class-specific higher-order cliques. 2015.
- [9] Alameen Najjar, Shun'ichi Kaneko, and Yoshikazu Miyanaga. Combining satellite imagery and open data to map road safety. In AAAI, 2017.
- [10] Olaf Ronneberger, Philipp Fischer, and Thomas Brox. U-net: Convolutional networks for biomedical image segmentation. *CoRR*, abs/1505.04597, 2015. URL http://arxiv.org/ abs/1505.04597.

Abstract

Big Data from Space refers to the massive spatio-temporal Earth and Space observation data collected by a variety of sensors - ranging from ground based to space-borne - and the synergy with data coming from other sources and communities. This domain is currently facing sharp development with numerous new initiatives and breakthroughs from intelligent sensors' networks to data science application. These developments are empowering new approaches and applications in various and diverse domains influencing life on earth and societal aspects, from sensing cities, monitoring human settlements and urban areas to climate change and security.

The goal of the Big Data from Space conference is to bring together researchers, engineers, developers, and users in the area of Big Data from Space. It is co-organised by ESA, the Joint Research Centre (JRC) of the European Commission, and the European Union Satellite Centre (SatCen). The 2019 edition of the conference was hosted by the German Aerospace Center (DLR) and held in the Alte Kongresshalle of Munich (Germany) from the 19th to the 21st of February 2019.

These proceedings consist of a collection of 75 short papers accepted for oral or poster presentation at the conference as a result of the peer-review process by the conference programme committee. The papers are lined up around the topics matching the oral sessions as well as the poster session, also organised by topics. These contributions provide a snapshot of the current research activities, developments, and initiatives in Big Data from Space.

This 4th edition of the Big Data from Space conference is directed towards 'Turning Data into Insights'. Indeed, while the first editions of the conference concentrated on technologies and platforms capable of sustaining the sharp increase of data streams originating from space sensors, the development of efficient and effective methodologies and algorithms capable of extracting insights from these data is gradually becoming the main challenge. In this context, artificial intelligence and machine learning techniques have started to play a key role as illustrated by numerous papers of this conference edition. Methodological developments are motivated by the pressing need to extract information on large areas and/or over long time series to better understand the dynamics of the processes that are shaping our planet and indeed our universe in the case of data collected by telescopes. The topic of analysis ready data has also emerged since the last edition and is closely linked with the development of new data cube representations. Big data from space is also introducing some new legal challenges and the need for further developments of standards and interoperable interfaces between the growing number of platforms hosting multi-petabyte scale data co-located with processing capabilities. All these topics as well as other generic key aspects of big data are mirrored in dedicated sections of these proceedings.

GETTING IN TOUCH WITH THE EU

In person

All over the European Union there are hundreds of Europe Direct information centres. You can find the address of the centre nearest you at: <u>http://europea.eu/contact</u>

On the phone or by email

Europe Direct is a service that answers your questions about the European Union. You can contact this service:

- by freephone: 00 800 6 7 8 9 10 11 (certain operators may charge for these calls),
- at the following standard number: +32 22999696, or
- by electronic mail via: http://europa.eu/contact

FINDING INFORMATION ABOUT THE EU

Online

Information about the European Union in all the official languages of the EU is available on the Europa website at: http://europa.eu

EU publications

You can download or order free and priced EU publications from EU Bookshop at: <u>http://bookshop.europa.eu</u>. Multiple copies of free publications may be obtained by contacting Europe Direct or your local information centre (see <u>http://europa.eu/contact</u>).

JRC Mission

As the science and knowledge service of the European Commission, the Joint Research Centre's mission is to support EU policies with independent evidence throughout the whole policy cycle.



EU Science Hub ec.europa.eu/jrc

- 9 @EU_ScienceHub
- **f** EU Science Hub Joint Research Centre
- in Joint Research Centre
- EU Science Hub



doi: 10.2760/848593 ISBN 978-92-76-00034-1